

Additional crossing of the Clarence River at Grafton Clarence Valley Council 20 April 2010



Project history

1960 Suggestion of a new crossing first discussed.

1999/ 2000 Existing road approaches.

2001/2002 Investigations commenced from *Susan Island and Lawrence*.

2003 Feasibility study released. Route selection process from Susan Island to Elizabeth Island

2004 Value Management workshop recommendation.

2005 - Deferral of project of 4 years.

2008 - Meeting with Minister.


Project history



2009

Review of project.

December - Traffic study released.



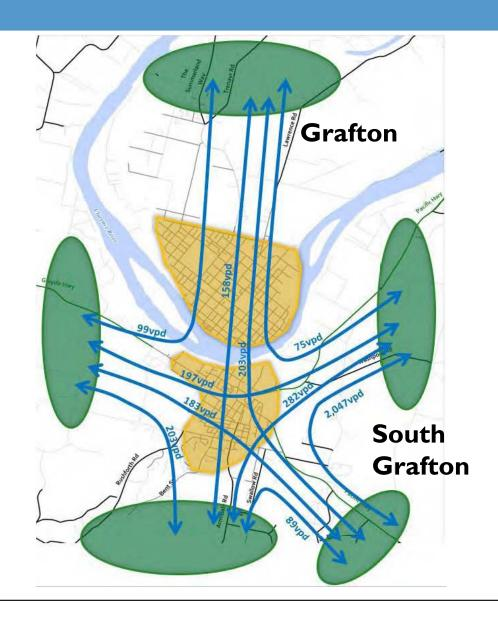


Traffic study

External to External

533 vehicles per day





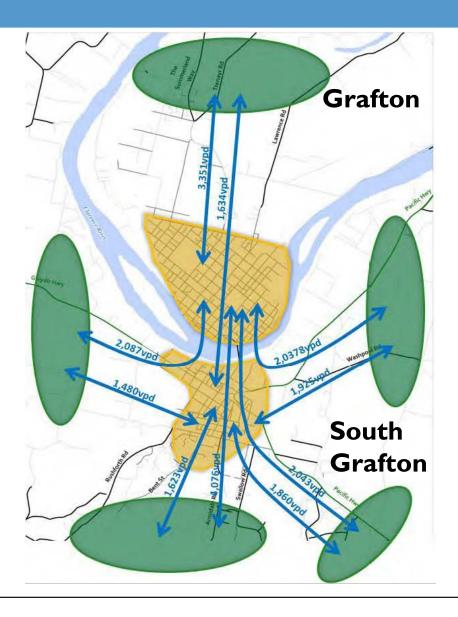
Traffic study



External to Internal

12,219 vehicles per day



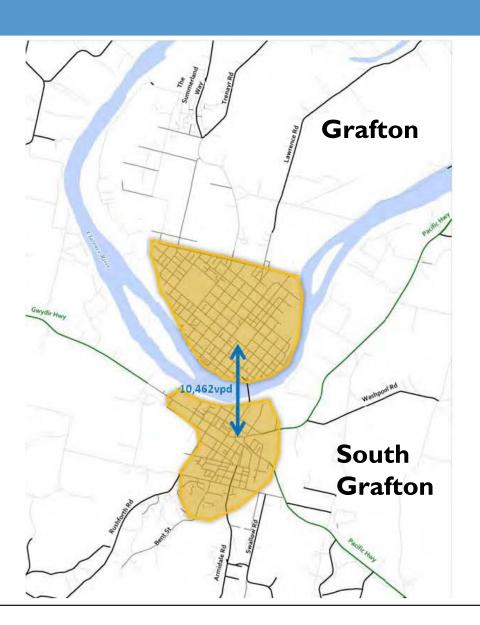


Traffic study

Internal to Internal

10,462 vehicles per day





Project history

2010



February - Preliminary options announced.





- Improve traffic efficiency between Grafton and South Grafton.
- Enhance safety for road users.
- Support regional and local economic development.
- Involve all stakeholders and consider their interests.
- Provide value for money.
- Minimise impacts on the environment.

The process

WE

ARE

HERE



COMMUNITY CONSULTATION

Issues paper.
Revise consultation plan.
Seek further community involvement
Develop meeting register.
Website updates
SMS/email alerts. PTIONS ent route options

> VALUE MANAGEMENT WORKSHOP

RED ROUTE SELECTION PROCESS

PRELIMINARY ENVIRONMENTAL INVESTIGATIONS Engineering and social options including considerations of community comments and refinement inputs/ adjustment of the preliminary options

RELEASE TRAFFIC STUDY REPORT (2009)

PRELIMINARY INVESTIGATION

Additional traffic studies

and development of four preliminary optiv

PUBLIC COMMENT ON T

PRELIMINARY OPTIONS AND

CONSIDERATION AND DECISION BY THE RTA AND THE MINISTER FOR TRANSPORT AND ROADS ON THE PREFERRED ROUTE Traffic – Heavy vehicle movements

Grafton

